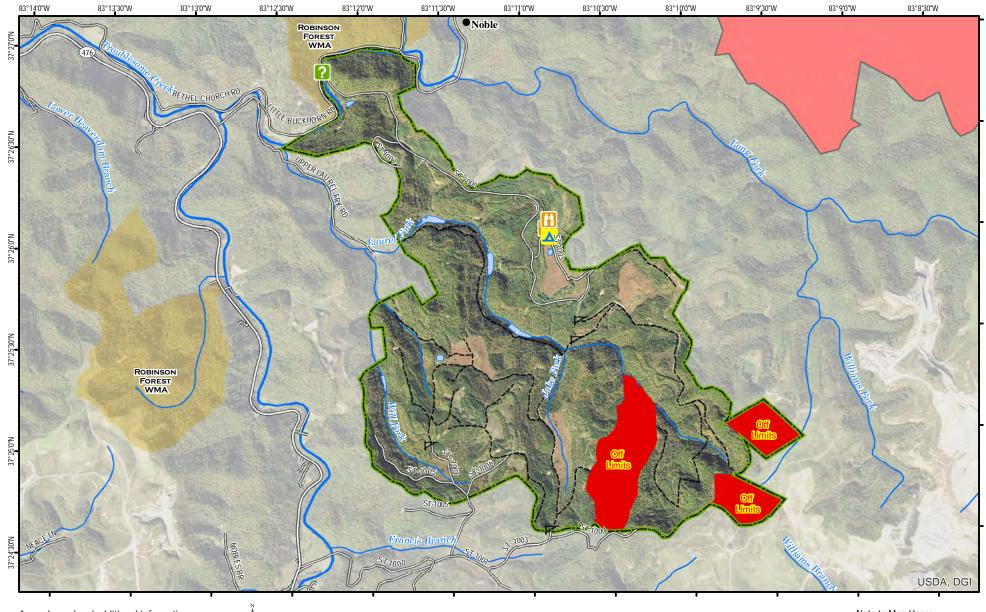


Paul Van Booven Wildlife Management Area

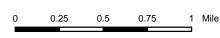




A map legend and additional information are provided on PDF pages that accompany this map.

Publication Date: 4/6/2020 Imagery from Farm Service Agency 2018





Scale 1:34,500





Note to Map Users

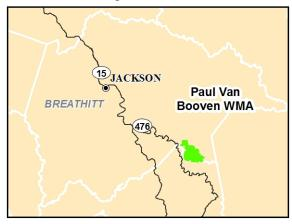
Map prepared by Kentucky Department of Fish & Wildlife Resources (KDFWR). Although KDFWR strives for accuracy, data used to create this map are from a variety of sources and dates; as such, KDFWR makes no representations regarding the accuracy or fitness for use of the information furnished herein.

Paul Van Booven WMA Information

Public Hunting Area Location



Regional Locator



WMA Overview

 $\textbf{Location \& Size:} \ Breathitt \ County, 2,293 \ acres.$

Contact: Becky Littleton 606-877-8409

Elevation: minimum 739 feet, maximum 1543 feet. **Entrance GPS coordinates:** Latitude N 37.4471.

Longitude W -83.2038

Area Habitat: mostly open land: open land 58%,

forest 41%, wetland 0%, open water 0%

Directions & Description:

Located off Kentucky HWY 476. From Jackson - travel approximately 6 miles on HWY 15 south, then east on HWY 476 approximately 12 miles. At Breathitt/Perry County line, turn left on Buckhorn Creek RD and travel less than one mile to gated entrance on the right. Area is gated and foot travel only is allowed behind any locked gate. Directions from Hazard - travel approximately 7 miles east on HWY 80, then west on HWY 476 approximately 14 miles. Turn right on Buckhorn Creek RD and follow directions above.

Paul Van Booven WMA is located in southeast Breathitt County. The WMA consists of over 2,000 acres of reclaimed surface mines and forests. The University of Kentucky owned property is the site of many ongoing research projects related to forest management and mine reclamation. Good to moderate populations of elk, quail, rabbits, deer, turkey and songbirds exist on the area.

Through the cooperative agreement with the University of Kentucky the area is an Elk Viewing Area and is closed to elk hunting.

The area is open for hunting under statewide regulations except for archery/crossbow only for deer.

Online Resources

Public Hunting Area users must abide by the Kentucky hunting, trapping, and fishing regulations. It is incumbent on persons using Public Hunting Areas to become familiar with these regulations. Kentucky Department of Fish & Wildlife Resources provides these regulations on our Web site at fw.ky.gov or by calling 1-800-858-1549.

Wildlife Management Area Map Notes & Legend

NOTE TO MAP USERS:

Small Boat Ramp

Large Boat Ramp
State Park Office

For most WMA maps the landscape is depicted using a combination of elevation contours, hillshading and a green tint indicating woodland areas that is derived from satellite imagery. On WMAs that are relatively small or have a history of surface mining aerial photography is used.

WMA Map Legend A **WMA Boundary** WMA Office Populated Place Information Kiosk Aerial photograph ---- Kentucky Boundary Check station Other Public Hunting Areas Interstate Highway **Elk Hunting Units** Mobility-impaired Hunting Blind Kentucky Parkway 1 Area Off Limits Trailhead ── U.S. Highway Horseback Trailhead No Hunting =169= State Highway Named Road Local Road Parking Lot Seasonally Restricted Access* Picnic Area Ė Mobility Impaired Hunting Area ==4596 Forest Service Road **A** Restrooms 3 Primitive Hunting Only Active Railroad M Foot Traffic Only Wildlife Viewing Site --- Abandoned Railroad ķτ Interpretive Site Open Water ----- Federal Recreation Trail 7 **Retriever Training Site** Wetland ---- State Park Trail Gate Woodland ===== WMA Road Δ Campground ---- WMA Foot Trail +++ Cemetery – – WMA Horse Trail Corps of Engineers Office • • • Gas Pipeline Waterfowl Blind =:=:= Powerline Rivers and Streams **Shooting Range Established Bank Access** Dam Fishing Pier Trout Waters Carrydown Launch Elevation Contour